GOVERNMENT OF NEWFOUNDLAND AND LABRADOR
DEPARTMENT OF JUSTICE AND PUBLIC SAFETY
ROYAL NEWFOUNDLAND CONSTABULARY

# JURISTAT REPORT 2022

### **TABLE OF CONTENTS**

Introduction	5
Anomalies	6
Amendments to UCR Classification	7
Calls to Service	9
Event Trend Report	13
Crimes against Person	20
Victims of Violence	24
Robberies	30
Crimes against Property	34
Break and Enter	37
Motor Vehicle Theft	42
Traffic	46

## LIST OF TABLES, FIGURES, AND MAPS

Table 1: 2022 Completed Calls by Priority	10
Table 2: 2022 Dispatched Completed Calls	10
Table 3: 2022 Total Dispatched Units	10
Table 4: 2022 Completed Calls – Report vs. No Report Occurrence	11
Table 5: 2022 Completed Calls by District	11
Table 6: 2022 Completed Calls by Municipality	11
Table 7: 2013 – 2022 Event Trend	14
Table 8: 2020 – 2022 Event Trend	15
Table 9: 2022 Crimes against Person Offences – All Jurisdictions	21
Table 10: 2018 - 2022 Crimes against Person – All Jurisdictions	22
Table 11: 2018 - 2022 Victims of Violence by Relationship to Accused	25
Table 12: 2022 Victims of Violence by Relationship to Accused	26
Table 13: 2018 – 2022 Victims of Violence by Gender and Classification	27
Table 14: 2022 Victims of Violence by Age, Gender and Classification	28
Table 15: 2022 Robberies by Classification	31
Table 16: 2018- 2022 Robberies by Classification	31
Table 17: 2022 Robberies by District	32
Table 18: 2022 Robberies by Municipality	32
Table 19: 2022 Crimes against Property – All Jurisdictions	35
Table 20: 2018 - 2022 Crimes against Property – All Jurisdictions	36
Table 21: 2022 Break and Enter by Classification	38
Table 22: 2022 Break and Enter by District	39
Table 23: 2022 Break and Enter by Municipality	40
Table 24: 2022 Break and Enter by Gender	40
Table 25: 2022 Break and Enter Offenders by Age	40
Table 26: 2022 Motor Vehicle Theft by Classification	43
Table 27: 2018 – 2022 Motor Vehicle Theft	43
Table 28: 2022 Motor Vehicle Theft by District	43
Table 29: 2022 Motor Vehicle Theft by Municipality	44
Table 30: 2022 Motor Vehicle Theft – Gender and Charged	44
Table 31: 2022 Motor Vehicle Theft by Age of Charged	44
Table 32: 2022 Collisions/Accidents by Offence Classification	47
Table 33: 2022 Collisions/Accidents by District	47
Table 34: 2022 Collisions by Municipality	48
Table 35: 2022 Impaired Driving Reports	49
Table 36: 2022 Highway Traffic Act Violations	50
Table 37: 2022 Collisions - Top Streets	52
Table 38: 2022 Collisions - Top Intersections	52

## LIST OF FIGURES AND MAPS

Figure 1: Top Five Crimes against Person	23
Figure 2: 2018 - 2022 Reported Sexual Assaults	29
Figure 3: 2018 - 2022 Reported Assaults	29
Figure 4: 2018 - 2022 Robbery by Classification	31
Figure 5: 2022 Break and Enter by Classification	38
Figure 6: 2018 - 2022 Break and Enter	39
Figure 7: 2018 - 2022 Motor Vehicle Theft	43
Figure 8: 2022 Collisions by Classification	47
Figure 9: 2022 Collisions by District	48
Map 1: 2022 Calls for Service – Northeast Avalon	12
Map 2: 2022 Robberies – Northeast Avalon	33
·	
Map 3: 2022 Break and Enters – Northeast Avalon	41
Map 4: 2022 Motor Vehicle Theft – Northeast Avalon	45
Map 5: 2022 Collisions – Northeast Avalon	51

### INTRODUCTION

As a police organization, the gathering and analyzing of statistical data is vital to police organizations. Statistics are necessary for overall police operations and form the basis of how we do our job and utilize resources. The Royal Newfoundland Constabulary's (RNC) Annual Juristat Report presents information on the short and long-term crime trends, violent and non-violent crime, at the provincial level within RNC Jurisdiction (Northeast Avalon, Corner Brook, and Labrador). Police-reported crime statistics represent one way to measure the nature and extent of crime in RNC jurisdiction.

Data on incidents that come to the attention of police are captured and forwarded to the Canadian Criminal Justice Statistics (CCJS) according to a nationally approved set of common scoring rules and definitions. The reader should note, however, that many factors could influence official crime statistics. These include reporting by the public to the police, reporting by police to the CCJS, and the impact of new initiative such as changes in legislation, policies or enforcement policies (Source: CCJS).

Acts that are chargeable under the *Canadian Criminal Code* are classified as criminal acts or 'crimes'. Examples of these acts include assault, mischief, and theft of vehicle. These acts are recorded using a police-reporting system and available for statistical and criminal review and analysis for the purpose of the RNC Annual Juristat Report. To provide a complete analytical review of police-reported data, a strategic analysis approach was utilized. Strategic crime analysis is concerned with operational strategies and provides information for resource allocation purposes. Its purpose is to identify unusual crime activities over certain periods of time and to provide police services more effectively and assist in community policing.

When an amendment to the *Criminal Code* creates a new offence or broadens the definition of an existing offence, the number of incidents reported to police will likely increase. This report is produced to demonstrate the scale, number and nature of recorded crimes offences and incidents within RNC Jurisdictions. It is intended for current topics of interest to the justice and public community and provides a detailed analysis of statistics on numerous topics and issues concerning RNC crimes rates.

### **DATA SOURCES**

To capture the calls for service that are being received by the Royal Newfoundland Constabulary, an in-house computer system called ICAN (Integrated Constabulary Automated Network) is used. Part of the ICAN network is composed of RMS (Records Management System) and CAD (Computer Aided Dispatch). Geographical Information Systems (GIS) technologies are used to "map crime" as a tool to assist and enhance problem solving and intelligence lead policing. To capture victim information, gender, and classification an in-house computer system called Report Warehouse is used.

The RNC 2022 Annual Juristat Report was prepared by the Information Services Division. Statistical data provided in the 2022 Annual Report is based on data uploaded on March 6, 2023. Please note that statistical data may change due to ongoing investigations, data review, and data quality.

### **ANOMALIES**

- The Canadian Government granted royal assent to Bill S-223: An Act to amend the Criminal Code and the
  Immigration and Refugee Protection Act (Trafficking in Human Organs), on December 15, 2022. The
  enactment of Bill S-223 amends the Criminal Code to create new offences in relation to trafficking in
  human organs, among other changes. Effective December 15, 2022, sections 240.1(1) Removal without
  informed consent and 240.1(2) financial transaction became punishable offences under the Criminal
  Code
- In order to align with the Canadian 2021 Census, the Canadian Centre for Justice and Community Safety Statistics (CCJCSS) modified existing gender code labels in the Uniform Crime Reporting (UCR) Survey. Option labels within the variables victim gender and charged/suspect chargeable gender were modified accordingly; F Female was changed to F Woman, M Male changed to M Man and D Gender Diverse will changed to D Non-binary. Please note that there was change to the codes used (F, M and D) these are changes to the label associated with each code only.
- On account of Joint Forces Operations with the Royal Canadian Mounted Police, Controlled Drugs and Substances charges undertaken through the RCMP but occurring within RNC jurisdiction in Corner Brook are reflected in this report. This is taken into consideration in effort to align with Statistics Canada's reporting on crime statistics. Affected statistics are marked with an \* on page 14 of this report.

#### AMENDMENTS TO UCR CLASSIFICATIONS

### 2022

Sexual offence Occurring Prior to January 4, 1983

Causing or Providing Conversion Therapy

Material Benefit from Conversation Therapy

Intimidation of a person to impede them from obtaining health services

Intimidation of a health professional to impede their duties

Intimidation of a person assisting in the performance of health services to impede

Promoting or Advertising Conversion Therapy

**Emergencies Act** 

Provincial Traffic: Fail to Stop or Remain

Provincial Traffic: Dangerous Driving Without Due Attention Provincial Traffic: Driving While Disqualified/License Suspended

AVL Report Review
Public Complaint Referral

Information Received on Firearm Possession Information Received on Firearm Trafficking

### 2021

No Noted Changes

### 2020

#### **Other Federal Statutes**

Quarantine Act

#### **Administrative/Operational Records**

AVL Report Review
Public Complaint Referral

### 2019

### **Crimes against Persons**

Sexual offence occurring prior to January 4, 1983 (Effective November 4, 2019)

### **Administrative/Operational Records**

Provincial Traffic Violation Fail to Stop or Remain (Effective January 1, 2019)

Provincial Traffic Dangerous Driving Without Due Attention (Effective January 1, 2019)

Provincial Traffic Violation Driving While Disqualified or, License Suspended (Effective January 1, 2019)

### 2018

### **Controlled Drugs and Substances**

Possession of illicit or over 30g dried cannabis (or equivalent) by adult (Effective June 21, 2018)

Possession of over 5g dried cannabis (or equivalent) by youth (Effective June 21, 2018)

Possession of budding or flowering plants, or more than four cannabis plants (Effective June 21, 2018)

Possession of cannabis by organization (Effective June 21, 2018)

Distribution of illicit, over 30g dried cannabis (or equivalent), or to an organization, by adult (*Effective June 21, 2018*)

Distribution of cannabis to youth, by adult (Effective June 21, 2018)

Distribution of over 5g dried cannabis (or equivalent), or to an organization, by youth (Effective June 21, 2018)

Distribution of budding or flowering plants, or more than four cannabis plants (Effective June 21, 2018)

Distribution of cannabis by organization (Effective June 21, 2018)

Possession of cannabis for purpose of distributing (Effective June 21, 2018)

Sale of cannabis to adult (Effective June 21, 2018)

Sale of cannabis to youth (Effective June 21, 2018)

Sale of cannabis to an organization (Effective June 21, 2018)

Possession of cannabis for purpose of selling (Effective June 21, 2018)

Importation and exportation of cannabis (Effective June 21, 2018)

Possession of cannabis for purpose of exportation (Effective June 21, 2018)

Obtain, offer to obtain, alter or offer to alter cannabis (Effective June 21, 2018)

Cultivate, propagate or harvest cannabis by adult (Effective June 21, 2018)

Cultivate, propagate or harvest cannabis by youth or organization (Effective June 21, 2018)

Possess, produce, sell, distribute or import anything for use in production or distribution of illicit cannabis (Effective June 21, 2018)

Use of young person in the commission of a cannabis offence (Effective June 21, 2018)

Other Cannabis Act (Effective June 21, 2018)

#### Traffic

Driving Under the Influence of An Unspecified Substance Causing Death (Motor Vehicle)

Driving Under the Influence of Alcohol and Drugs Causing Bodily Harm (Motor Vehicle) (Effective June 21, 2018)

Driving Under the Influence of an Unspecified Substance Causing Bodily Harm (Motor Vehicle) (Effective June 21, 2018)

Impaired (Alcohol and Drugs) Operation of Motor Vehicle / Vessel / Aircraft (Effective June 21, 2018)

Impaired (unspecified) Operation of Motor Vehicle / Vessel / Aircraft (Effective June 21, 2018)

Failure Or Refusal to Comply with Demand (Alcohol) (Effective December 18, 2018)

Failure Or Refusal to Comply with Demand (Alcohol and Drugs) (Effective December 18, 2018)

Failure Or Refusal to Comply with Demand (Drugs) (Effective December 18, 2018)

Failure Or Refusal to Comply with Demand (Unspecified) (Effective December 18, 2018)

Failure or Refusal to Comply with Demand Causing Bodily Harm (Alcohol) (Effective December 18, 2018)

Failure or Refusal to Comply with Demand Causing Bodily Harm (Alcohol and Drugs) (Effective December 18, 2018)

Failure or Refusal to Comply with Demand Causing Bodily Harm (Drugs) (Effective December 18, 2018)

Failure or Refusal to Comply with Demand Causing Bodily Harm (Unspecified) (Effective December 18, 2018)

Failure Or Refusal to Comply with Demand Causing Death (Alcohol) (Effective December 18, 2018)

Failure Or Refusal to Comply with Demand Causing Death (Alcohol and Drugs) (Effective December 18, 2018)

Failure Or Refusal to Comply with Demand Causing Death (Drugs) (Effective December 18, 2018)

Failure Or Refusal to Comply with Demand Causing Death (Unspecified) (Effective December 18, 2018)

### 2016

### **Crimes against Persons**

Agreement or Arrangement - sexual offence against child (Effective April 25, 2017)

Bestiality - in presence of, or incites, a child (Effective April 25, 2017)

Parent or guardian procuring sexual activity (Effective April 25, 2017)

Householder permitting sexual activity (Effective April 25, 2017)

Obtaining sexual services for consideration (Effective April 25, 2017)

Obtaining sexual services for consideration from person under the age of 18 years (Effective April 25, 2017)

Material benefit from sexual services (Effective April 25, 2017)

Material benefit from sexual services provided by person under the age of 18 years (Effective April 25, 2017)

Procuring (Effective April 25, 2017)

Procuring a person under the age of 18 years (Effective April 25, 2017)

Advertising sexual services (Effective April 25, 2017)

### Criminal Code - Other

Common Bawdy House (Effective April 25, 2017)

Child pornography (making or distributing) (Effective April 25, 2017)

## **CALLS FOR SERVICE**

**TABLE 1: COMPLETED CALLS BY PRIORITY** 

DRIORITY	TOTAL								
PRIORITY	2022	2021	2020						
1	31448	28661	26866						
2	11880	12406	12730						
3	16954	16946	17162						
4	12807	11472	12056						
TOTAL	73089	69485	68814						

### NOTES ON TABLE 1: COMPLETED CALLS BY PRIORITY

Call priorities are listed as follows: Priority 1 – Immediate dispatch, Priority 2 – Dispatch within 30 minutes, Priority 3 – Dispatch to arrive within one hour, Priority 4 – Alternative response to mobile dispatch.

**TABLE 2: DISPATCHED COMPLETED CALLS** 

CALL TYPE	TOTAL						
CALL TYPE	2022 2021 2020						
Dispatched	54793	52106	51078				
Not Dispatched	18296	17379	17736				
TOTAL	73089	69485	68814				

NOTES ON TABLE 2: COMPLETED CALLS - DISPATCHED CALLS

In 2022, dispatched calls comprised of three quarters of all calls.

**TABLE 3: TOTAL DISPATCHED UNITS** 

TIME	DISPATCHED CALLS	TOTAL DISPATCHED UNITS
0001 – 0200	4392	8192
0201 – 0400	3268	6194
0401 – 0600	1923	3559
0601 – 0800	1789	3082
0801 – 1000	4878	7458
1001 – 1200	5006	8117
1201 – 1400	5023	8327
1401 – 1600	5929	9741
1601 – 1800	5327	9183
1801 – 2000	4649	7919
2001 – 2200	7101	11763
2201 – 2400	5508	9843
TOTAL	54793	93378

**NOTES ON TABLE 3: TOTAL DISPATCHED UNITS** 

Based on the total number of calls dispatched, the total dispatched units column of Table 3 illustrates the number of units dispatched to each call. A unit may comprise a police vehicle, ambulance, or a fire truck.

**TABLE 4: COMPLETED CALLS – REPORT VS NO REPORT OCCURRENCE** 

DECLUT	TOTAL						
RESULT	2022	2021	2020				
Report Occurrence	36821	35562	34501				
No Report Occurrence	36268	33923	34313				
TOTAL	73089	69485	68814				

NOTES ON TABLE 4: COMPLETED CALLS - REPORT VS. NO REPORT OCCURRENCE

2022 Calls for Service requiring a report totaled 50.4% of all completed calls.

**TABLE 5: COMPLETED CALLS BY DISTRICT** 

DISTRICT	TOTAL					
DISTRICT	2022	2021	2020			
Northeast Avalon	62401	59381	59159			
Corner Brook	8126	7671	7235			
Labrador	2501	2375	2324			
Outside Jurisdiction	61	58	80			
TOTAL	73089	69485	68814			

NOTES ON TABLE 5: COMPLETED CALLS BY DISTRICT

In the following figure, we see that 85.38% of the calls for service in 2022 were in the Northeast Avalon, followed by Corner Brook with 11.11% of calls.

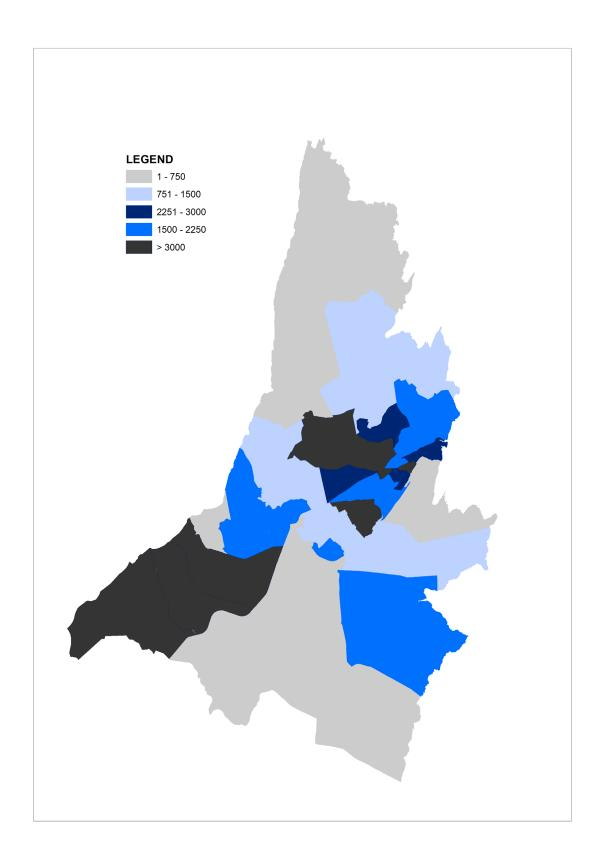
**TABLE 6: COMPLETED CALLS BY MUNICIPALITY** 

MUNICIPALITY	TOTAL
St. John's	47001
Corner Brook	8130
Mount Pearl	5239
Conception Bay South	4235
Paradise	3113
Labrador City	1764
Portugal Cove – St. Philips	976
Torbay	973
Wabush	572
Pouch Cove	269
Logy Bay – Middle Cove – Outer Cove	254
Churchill Falls	167
Petty Harbour – Maddox Cove	147
Flatrock	136
Outside Jurisdiction	63
Bauline	50
TOTAL	73089

NOTES ON TABLE 6: 2022 COMPLETED CALLS BY MUNICIPALITY

St. John's had the highest calls by municipality, followed by Corner Brook and Mount Pearl. This is expected, as St. John's has the highest population per municipality.





## **EVENT TREND REPORT**

**TABLE 7: 2013 - 2022 EVENT TREND** 

	IADL	7: 2013	- 2022	LVLINI	INLIND	1		1	1	
OFFENCE CLASSIFICATION BY JURISDICTION	2022	2021	2020	2019	2018	2017	2016	2015	2014	2013
Northeast Avalon										
Violent Crimes - Crimes Against Person	3903	3710	3490	3224	3861	3579	3329	3431	3384	3577
Crimes Against Property	8829	6474	6650	7452	8551	7294	8731	8846	8950	10147
Other Criminal Code	3194	2778	2765	3438	3827	3392	3477	3139	3020	3209
Controlled Drugs and Substances	90	65	80	115	216	265	320	362	428	617
Other Federal Statues	29	40	82	279	428	296	286	160	97	124
Traffic Violations and Impaired Operations	720	677	711	651	936	1024	1077	1121	1275	1388
Total Criminal Code Violations	15925	13793	13778	15159	17819	15850	17220	17059	17154	19062
Provincial Traffic Offences	8115	13350	13120	15764	16361	17864	21443	19132	21148	20506
Motor Vehicle Accidents	2103	2149	2384	3398	3881	4157	4629	4921	5366	5404
Corner Brook										
Violent Crimes - Crimes Against Person	358	399	392	296	429	449	437	530	441	534
Crimes Against Property	826	646	561	696	958	868	882	819	949	963
Other Criminal Code	507	433	347	375	504	595	550	692	639	642
Controlled Drugs and Substances	20*	17	17	26	84	96	111	161	88	132
Other Federal Statues	3	8	3	13	38	22	27	44	41	63
Traffic Violations and Impaired Operations	99	136	129	136	108	157	147	153	164	175
Total Criminal Code Violations	1691	1642	1449	1542	2121	2187	2154	2399	2322	2509
Provincial Traffic Offences	3010	3908	4444	6105	5995	5852	5438	3713	2537	2404
Motor Vehicle Accidents	360	321	356	444	459	456	451	517	535	598
Labrador										
Violent Crimes - Crimes Against Person	82	87	128	153	205	124	106	99	105	118
Crimes Against Property	85	116	114	147	172	140	176	191	151	213
Other Criminal Code	44	39	27	36	59	33	32	44	26	50
Controlled Drugs and Substances	3	2	4	2	18	12	25	36	12	27
Other Federal Statues	2	2	4	0	9	2	1	0	1	12
Traffic Violations and Impaired Operations	46	26	25	41	42	41	31	43	45	66
Total Criminal Code Violations	211	272	301	379	505	352	371	413	340	486
Provincial Traffic Offences	1020	664	741	1840	1440	1796	1968	2160	2331	1737
Motor Vehicle Accidents	124	144	151	201	164	139	136	152	199	282
All Jurisdictions										
Violent Crimes - Crimes Against Person	4342	4196	4010	3673	4495	4152	3872	4060	3930	4229
Crimes Against Property	9740	7236	7325	8295	9681	8302	9789	9856	10050	11323
Other Criminal Code	3745	3250	3138	3849	4349	4020	4059	3875	3685	3901
Controlled Drugs and Substances	113*	84	101	143	318	373	456	559	528	776
Other Federal Statues	34	103	89	292	475	320	314	204	139	199
Traffic Violations and Impaired Operations	865	839	865	828	908	1222	1255	1317	1484	1629
Total Criminal Code Violations	17834*	15707	15528	18167	20226	18389	19745	19871	19816	22057
Provincial Traffic Offences	12145	17922	18305	23709	23796	25512	28849	25005	26016	24647
Motor Vehicle Accidents	2587	2614	2866	4043	4434	4752	5216	5590	6100	6284
1										

Notes on Table 7: 2013 - 2022 Event Trend Report

A ten year comparison of crime trends for all three districts.

**TABLE 8: 2020 - 2022 EVENT TREND** 

TABLE	EVENT T	ILLIAD	2024			2000			
		2022	I		2021			2020	
OFFENCE CLASSIFICATION	Northeast	Corner	Labrador	Northeast	Corner	Labrador	Northeast	Corner	Labrador
MOLENT CRIMES CRIMES ACAINST REDCOM	Avalon	Brook		Avalon	Brook		Avalon	Brook	
VIOLENT CRIMES - CRIMES AGAINST PERSON  Murder 1st Degree	1	0	0	0	0	0	0	0	0
Murder 1st Degree	0	0	0	3	0	0	1	0	0
Murder 2nd Degree  Manslaughter	_		_					_	
	0	0	0	0	0	0	1	0	0
Criminal Negligence Causing Death	_	_	0		0	_	2	0	
Attempted Murder	2	0	0	0	0	0	0	0	0
Conspiracy to Commit Murder	0	0	0	0	0	0	1	0	0
Sexual Assault With a Weapon	3	0	0	1	0	0	1	0	0
Sexual Assault	216	32	5	198	27	5	186	16	9
Sexual Interference – 16 yrs	11	1	0	15	2	0	10	3	1
Invitation to Sexual Touching	7	0	0	8	2	1	4	3	0
Sexual Exploitation – 16 yrs	3	0	0	2	0	0	3	2	0
Sexual Exploitation – Person with Disability	0	0	0	0	0	0	1	0	0
Incest	0	0	0	0	0	0	1	0	0
Corrupting Morals of a Child	0	0	0	0	0	0	1	0	0
Luring a Child Via Computer (formerly 3461)	1	0	0	6	1	0	8	3	0
Agreement or Arrangement – Sexual Offence Against a Child (effective 2012-08-09)	10	1	0	6	1	0	5	1	0
Sex Explicit Material to Child with Intent	2	0	0	1	0	0	5	0	0
Non-Consensual distribution of Intimate Image	35	8	0	25	8	1	18	7	2
Anal Intercourse	0	0	0	0	0	0	0	0	0
Bestiality – Commit/Compel/Incite Pers	1	0	0	0	0	0	0	0	0
Voyeurism (Effective April 1, 2008)	2	0	0	1	1	0	4	0	0
Aggravated Assault (Level 3)	21	0	1	13	0	0	12	1	1
Assault With Weapon Causing Bodily Harm (Level 2)	274	23	8	245	14	1	267	7	2
Assault (Level 1)	1365	142	36	1430	136	44	1274	144	55
Unlawfully Causing Bodily Harm	0	0	0	0	0	0	1	0	0
Discharging a Firearm with Intent	18	0	0	13	0	1	9	1	1
Using Firearm or Imitation in Commission of Offense (formerly 3360) (Effective April 1, 2008)	10	0	0	20	0	0	16	0	0
Pointing a Firearm	17	0	0	9	0	0	10	1	0
Assault Against Peace/Police Officer	68	5	0	69	5	0	66	11	0
Assault Against Peace/Police Officer with Weapon	4	0	0	18	0	0	12	1	0
Assault Against Peace/Police Officer - Aggravated	0	0	0	1	0	0	1	0	0
Criminal Negligence Causing Bodily Harm	3	0	0	0	0	0	0	0	0
Other Assaults	25	4	0	27	7	2	28	4	2
Kidnapping Sec 279 (1A-C)	2	0	0	2	1	0	1	0	1
Forcible Confinement	27	3	0	15	3	0	25	1	1
Hostage- Taking	0	2	0	0	0	0	2	0	0
Trafficking In Persons	1	0	0	0	0	0	0	0	0
Abduction Under 14	3	0	0	0	0	0	0	1	0
Abduction Under 16	0	0	0	1	0	0	1	0	0
Abduction (Contravening a Custody Order)	0	0	0	0	0	0	1	0	0
Abduction (No Custody Order)	1	0	0	0	0	0	0	0	0
Robbery with Firearm	16	1	0	14	0	0	5	2	0
Robbery with Other Offensive Weapon	85	1		63	2		45	3	
Other Robbery	1		0			1			1
Extortion	104	1	0	53	7	2	46	2	0
	59	4	7	25	6	2	34	3	1
Intimidation - Justice System Participant/Journalist	2	1	0	1	0	0	0	0	0
Intimidation – Non-Justice Participant	0	1	0	0	0	0	1	0	0

**TABLE 8: 2020 - 2022 EVENT TREND** 

170	IKEND								
		2022			2021		2020		
OFFENCE CLASSIFICATION	Northeast	Corner	Labrador	Northeast	Corner	Labrador	Northeast	Corner	Labrador
ANOLEME CRIMES CRIMES ACAINST REPORT	Avalon	Brook		Avalon	Brook		Avalon	Brook	
VIOLENT CRIMES - CRIMES AGAINST PERSON  Criminal Harassment	277	21	8	260	37	11	275	45	15
Indecent Communications	50	10	2	43	14	1	15	5	0
Uttering Threats to Person (Amended April 1, 2008)	1171	97	15	1121	125	15	1091	126	36
Arson – Disregard for Human Life									
Other Violent Violations	2	0	0	2	0	0	0	0	0
	1	0	0	0	0	0	0	0	0
Obtaining Sexual Services for Consideration	1	0	0	0	0	0	0	0	0
Material Benefit from Sexual Services	0	0	0	0	0	0	0	0	1
Procuring Other Baland Office and Couries Booth	0	0	0	0	0	0	0	0	0
Other Related Offences Causing Death	1	0	0	1	0	0	0	0	0
Total Violent Crimes - Crimes Against Person	3903	358	82	3711	399	87	3490	392	128
CRIMES AGAINST PROPERTY Arson	20	3	0	19	4	0	11	2	0
Break and Enter - Commercial	286	19	1	161	12	5		9	4
Break and Enter - Residential		 		469		_	175		8
Break and Enter - Other	523	39	7	93	28	5	443	26	4
Break and Enter - Ottler  Break and Enter - Cottage and Seasonal Residence	145	9	0		9	2	104	8	
	2	0	1	4	0	2	2	1	3
Break and Enter - Home Invasion	28	3	1	29	11	0	31	4	0
Break and Enter - Firearms	4	0	0	1	0	0	0	0	0
Theft Over - Bicycle	3	0	0	0	1	0	1	0	0
Theft Over - Electricity, Gas or Telecommunications	35	9	0	43	0	0	16	4	4
Theft Over - Other	51	7	1	40	3	2	46	5	0
Theft Over - Property with Serial Number	24	8	0	11	5	2	6	4	0
Theft Over from Motor Vehicle	29	2	0	21	3	0	20	0	0
Theft Over - Plate Validation	9	1	0	5	1	0	6	0	1
Shoplifting Over (Effective April 1, 2008)	29	2	0	22	11	0	23	2	0
Motor Vehicle Theft (Effective January 1, 2012)	370	33	2	233	5	2	279	10	5
Theft Under - Bicycle	37	3	1	33	10	0	32	6	0
Theft Under – Bicycle with Serial Number	3	0	0	2	1	0	0	0	0
Theft Under - Electricity/Gas/Telecommunication	135	14	0	84	11	2	15	13	1
Theft Under - Other	1178	162	13	799	93	25	866	84	13
Theft Under - Property with Serial Number	22	7	0	54	21	2	76	18	6
Theft Under from Motor Vehicle	532	15	1	407	18	2	636	20	4
Theft of Plate Validation	52	0	0	42	1	0	59	2	0
Shoplifting Under (Effective April 1, 2008)	2141	194	9	1358	124	7	824	95	3
Possession of Stolen Goods Under	55	3	0	59	11	0	64	8	0
Possession of Stolen Goods Over	48	1	0	16	1	0	16	0	0
Trafficking in Stolen Goods Under 5000 (Effective	2	1	0	0	0	0	2	0	0
Jan./ 1, 2012)									
Trafficking in Stolen Goods Over 5000	1	0	0	0	0	0	0	0	0
Fraud	932	85	13	838	94	16	885	58	16
ldentity Theft	14	2	0	16	5	0	5	1	0
ldentity Fraud	18	1	0	13	2	0	6	3	1
Mischief (Effective April 1, 2008)	2099	203	35	1603	161	42	2002	180	41
Mischief to Religious Property Motivated by Hate (Extracted from 2170) (Effective April 1, 2008)	2	0	0	1	0	0	0	0	0
Total Crimes Against Property	8829	826	85	6474	646	116	6650	561	114

**TABLE 8: 2020 - 2022 EVENT TREND** 

17	TABLE 8: 2020 - 2022 EVENT TREND								
		2022			2021			2020	
	Northeast	Corner Brook	Labrador	Northeast	Corner	Labrador	Northeast	Corner	Labrador
OFFENCE CLASSIFICATION	Avalon			Avalon	Brook		Avalon	Brook	
OTHER CRIMINAL CODE  Communicate for purpose of obtaining sexual		<u> </u>							
services while visible to school ground	0	0	0	0	0	0	1	0	0
Other Gaming and Betting	1	3	3	2	0	0	0	1	0
Explosives	1	0	0	3	0	1	2	0	0
Weapons Possession Contrary to Order	9	1	1	7	0	0	6	0	0
Possession of Weapons	103	7	5	100	4	4	74	4	3
Unauthorized Importing /Exporting Weapons	2	0	0	2	0	0	4	0	0
Firearms Documentation / Administration	17	5	0	28	2	2	28	2	1
Weapons - Trafficking	2	0	0	1	0	0	1	0	0
Unsafe Storage of Firearm	6	2	1	6	2	0	3	1	0
Bail Violation	1701	183	10	1414	124	3	1323	99	4
Recognizance Violation	0	0	0	0	0	0	0	0	0
Counterfeiting Currency	15	0	0	12	0	0	12	2	0
Disturbing the Peace		79				5			4
	174	_	11	150	87	0	180	80	•
Escaping Custody Indecent Act	1	0	0	14	0		4	2	0
	38	3	0	48	7	1	39	5	0
Producing / Distributing Child Pornography	19	5	2	24	1	0	16	1	1
Child Pornography	11	1	2	5	1	2	18	2	1
Corrupting Morals (Amended April 1, 2008)	0	0	0	0	0	0	0	0	0
Obstructing Public / Peace Officer	106	7	0	99	5	0	90	7	1
Prisoner Unlawfully at Large	25	1	0	17	1	0	11	0	0
Trespassing at Night	21	5	0	21	10	0	23	5	0
Failure to Appear	28	96	4	34	102	1	40	63	1
Breach of Probation	641	98	2	515	60	12	659	55	5
Uttering Threats to Property/Animals	116	5	1	156	17	5	139	14	2
Public Incitement of Hatred	0	0	0	0	0	0	0	0	0
Offences Against Public Order (Part II CC)	0	0	1	0	0	0	1	0	0
Hoax – Terrorism	0	0	0	0	0	0	0	0	0
Firearms and Other Offensive Weapons (Part III CC)	73	4	1	49	5	3	34	1	2
Offences Against the Administration of Law and Justice (Part IV CC)	38	0	0	47	0	0	42	1	0
Sexual Offences, Public Morals & Disorderly Conduct (Part V CC)	0	0	0	1	0	0	0	1	0
Invasion of Privacy (Part VI CC)	2	0	0	0	0	0	0	1	0
Offences Against the Person and Reputation (Part VII CC)	1	1	0	1	0	0	0	0	0
Offences Against the Rights of Property (Part IX CC)	20	0	0	7	1	0	4	0	0
Fraudulent Transactions Relating to Contracts & Trade (Part X CC)	3	0	0	2	1	0	1	0	0
Willful and Forbidden Acts in Respect of Certain Property (Part XI CC)	5	0	0	3	0	0	1	0	0
Offences Related to Currency (Part XII CC)	1	0	0	0	0	0	0	0	0
Proceeds of Crime (Part Xii Cc)	0	0	0	0	0	0	1	0	0
Attempts, Conspiracies, Accessories (Part XIII CC)	5	0	0	0	0	0	0	0	0
Commit Offense for Criminal Investigation	4	0	0	0	0	0	0	0	0
Participate In Activities Of Criminal Organization	4	0	0	0	0	0	0	0	0
All other Criminal Code (includes Parts XII.1, XII.2	1	1	0	5	3	0	8	0	1
CC) Total Other Criminal Code	3194	507	44	2773	433	39	2765	347	26
Total Other Chillina Code	3134	307	44	2//3	433	33	2/05	34/	20

**TABLE 8: 2019 - 2021 EVENT TREND** 

_	TABLE 0.		OZI LVL	INI IKEN			2020			
		2022			2021			2020		
OFFENIOR OF ACCUSION THOM	Northeast	Corner	Labrador	Northeast	Corner	Labrador	Northeast	Corner	Labrador	
OFFENCE CLASSIFICATION	Avalon	Brook		Avalon	Brook		Avalon	Brook		
OTHER CRIMINAL CODE										
Total Criminal Code	15925	1691	211	13494	1642	272	12905	1300	268	
Total Controlled Drugs and Substances	90	13	3	65	17	2	80	17	4	
Total Other Federal Statues	29	3	2	40	8	2	82	3	4	
TRAFFIC VIOLATIONS										
Dangerous Operation Causing Bodily Harm (Motor Vehicle)	3	0	0	3	0	0	2	0	0	
Dangerous Operation of Motor Vehicle	20	1	2	15	3	0	11	1	0	
Dangerous Operation of Motor Vehicle - Evading Police	59	10	1	78	4	0	80	15	0	
Driving under the Influence of Alcohol Causing Death	1	0	0	1	0	0	1	0	0	
Driving under the Influence of Drugs Causing Death	0	0	0	0	0	0	0	0	0	
Driving under the Influence of Alcohol Causing Bodily Harm	1	0	0	2	0	0	1	1	0	
Driving under the Influence of Alcohol and Drugs Causing Bodily	1	0	0	2	0	0	1	1	0	
Impaired (Alcohol) Operation of Motor vehicle or over 80mg	218	34	21	221	45	8	289	35	10	
Impaired (Drugs) Operation of Motor vehicle or over 80mg	41	13	12	78	11	2	67	9	4	
Impaired (Alcohol and Drugs) Operation of Motor vehicle	109	13	6	53	25	7	60	25	5	
Impaired (Unspecified) Operation of Motor Vehicle	138	11	0	115	19	4	78	9	4	
Failure or Refusal to Comply With Demand (Alcohol)	26	2	1	25	7	2	28	5	2	
Failure or Refusal to Comply With Demand (Alcohol and Drugs)	12	0	0	6	0	0	7	1	0	
Failure or Refusal to Comply With Demand (Drugs)	6	0	0	5	0	0	1	2	0	
Failure or Refusal to Comply With Demand (Unspecified)	3	1	0	1	0	0	1	0	0	
Failure or Refusal to Comply With Demand Causing Bodily Harm (Alcohol)	0	0	0	0	0	0	0	0	0	
Failure or Refusal to Comply With Demand Causing Bodily Harm (Alcohol and Drugs)	0	0	0	0	0	0	0	0	0	

**TABLE 8: 2020 - 2022 EVENT TREND** 

	2022				2021		2020			
			1		1	1		1		
OFFENCE CLASSIFICATION	Northeast Avalon	Corner Brook	Labrador	Northeast Avalon	Corner Brook	Labrador	Northeast Avalon	Corner Brook	Labrador	
Failure or Refusal to Comply With Demand Causing Bodily Harm (Unspecified)	0	0	0	0	0	0	0	0	0	
Failure or Refusal to Comply With Demand Causing Death (Alcohol)	0	0	0	0	0	0	0	0	0	
Failure or Refusal to Comply With Demand Causing Death (Alcohol and Drugs)	0	0	0	0	0	0	0	0	0	
Failure or Refusal to Comply With Demand Causing Death (Drugs)	0	0	0	0	0	0	0	0	0	
Failure or Refusal to Comply With Demand Causing Death (Unspecified)	0	0	0	0	0	0	0	0	0	
Failing to Stop Causing Bodily Harm	1	0	0	2	0	0	3	0	0	
Failing to Stop or Remain	35	10	3	27	6	3	25	11	0	
Driving While Prohibited	46	4	0	43	16	0	56	14	0	
Total Traffic Violations and Impaired Operations	720	99	46	677	136	26	711	129	25	
PROVINCIAL TRAFFIC OFFENCES										
Failure to Stop or Remain	35	10	3	20	3	2	25	3	3	
Dangerous Driving Without Due Attention	6	2	1	1	2	1	2	0	1	
Other Moving Traffic Violations	7048	2087	967	11963	2969	625	11326	3080	689	
Parking Violations	237	759	15	249	790	16	373	1226	35	
Driver's License Seizure	1	0	1	9	5	0	8	10	0	
Roadside Suspension	239	25	8	244	40	0	236	22	2	
Checkstop Program	1	23	4	0	13	0	1	23	1	
Insurance Coverage Violation	530	104	21	858	85	19	1141	79	11	
Other Traffic - Written Warning	18	0	0	6	1	1	10	1	0	
Total Provincial Traffic Offences	8115	3010	1020	13350	3908	664	13122	4444	742	
MOTOR VEHICLE ACCIDENTS										
Fatal Collisions	7	1	0	9	0	1	9	0	1	
Non-Fatal Injury Collisions	580	56	13	770	54	6	648	59	8	
Non-Reportable Collisions	193	60	11	201	59	17	264	36	15	
Property Damage Collisions	1323	243	100	1165	208	120	1463	236	127	
Total Motor Vehicle Accidents	2103	360	124	2145	321	144	2384	331	151	

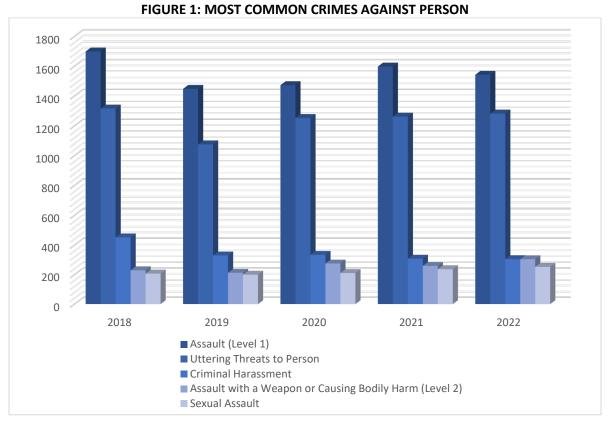
## **CRIMES AGAINST PERSON**

### **TABLE 9: CRIMES AGAINST PERSON OFFENCES – ALL JURISDICTIONS**

CLASSIFICATION	COUNT
Assault	1543
Uttering Threats to Person	1283
Criminal Harassment	306
Assault with a Weapon or Causing Bodily Harm	305
Sexual Assault	253
Robbery – Other	104
Robbery with Other Offensive Weapon	86
Assault against a Peace/Public Officer	73
Extortion	70
Indecent/Harassing Communications	62
Non-Consensual distribution of Intimate Image	43
Forcible Confinement	30
Other Assaults	29
	29
Aggravated Assault Discharge Firearm with Intent	18
	17
Pointing a Firearm	
Robbery with Firearm	17
Sexual Interference – 16 yrs	12
Arrangement – Sexual Offence Against Child	11
Using Firearm in Commission of Offence	10
Invitation to Sexual Touching – 16 yrs	7
Assault to Officer with Weapon	4
Sexual Assault with a Weapon	3
Sexual Exploitation – 16 yrs	3
Criminal Negligence Causing Bodily Harm	3
Abduction Under 14	3
Intimidation of a Justice System Participant or a Journalist	3
Attempted Murder	2
Voyeurism	2
Sex Explicit Material to Child with Intent	2
Kidnapping – Sec 279(1A-C)	2
Hostage-Taking	2
Arson – Disregard for Human Life	2
Murder 1st Degree	1
Manslaughter	1
Other Related Offences Causing Death	1
Luring a Child Via Computer	1
Bestiality – Commit/Compel/Incite Pers	1
Trafficking in Persons	1
Abduction (No Custody Order)	1
Intimidation of a Non-Justice System Participant	1
Other Violent Violations	1
Obtaining Sexual Services for Consideration	1
TOTAL	4342

TABLE 10: 2018 - 2022 CRIMES AGAINST PERSON - ALL JURISDICTIONS

TABLE 10: 2018 - 2022 CRIMES AGAINST PERSON – ALL JU				2010	2010
CLASSIFICATION Violations Causing Death or Attempting the Commission of a Capital Crime	2022	2021	2020	2019	2018
Murder 1st Degree	1	0	0	0	2
Murder 2nd Degree	0	3	1	4	0
Manslaughter	1	0	1	0	0
Attempted Murder	2	0	0	0	2
Conspiracy to Commit Murder	0	0	1	0	0
Criminal Negligence causing Death	0	0	2	1	0
Other Related Offences Causing Death	1	1	0	0	0
Sexual Assaults					
Sexual Assault with a Weapon	3	2	1	2	0
Sexual Assault	253	237	211	200	207
Sexual Interference – 16 yrs	12	18	14	9	8
Invitation to Sexual Touching – 16 yrs	7	11	7	2	8
Sexual Exploitation – 16 yrs	3	2	5	1	2
Sexual Exploitation – person with disability	0	0	1	0	0
Incest	0	1	1	0	0
Corrupting Morals of a Child	0	0	1	0	0
Luring a Child Via Computer	1	7	11	7	15
Arrangement – Sexual Offence Against Child	11	7	6	10	12
Non-Consensual distribution of Intimate Image	43	35	27	21	23
Voyeurism	2	2	4	7	5
Sex Explicit Material to Child with Intent	2	1	5	2	2
Bestiality – Commit/Compel/Incite Pers	1	0	0	0	0
Assaults					
Aggravated Assault	22	13	14	7	17
Assault with a Weapon or Causing Bodily Harm	305	260	276	213	230
Assault	1543	1598	1473	1448	1699
Unlawfully Causing Bodily Harm	0	0	1	0	0
Discharge Firearm with Intent	18	15	11	7	26
Using Firearm in Commission of Offence	10	20	16	15	13
Pointing a Firearm	17	10	11	11	21
Assault against a Peace/Public Officer	73	74	77	57	70
Assault to Officer with Weapon	4	18	13	4	6
Assault to Officer – Aggravated	0	1	1	0	0
Criminal Negligence Causing Bodily Harm	3	0	0	0	0
Other Assaults	29	37	34	40	36
Violations Resulting in Deprivation of Freedom					
Kidnapping	0	0	0	2	1
Kidnapping – Sec 279(1A-C)	2	3	2	0	0
Forcible Confinement	30	18	27	24	33
Hostage-Taking Trafficking in Passage	2	0	2	0	2
Trafficking in Persons	1	0	0	0	0
Abduction Under 14	3	0	1	3	3
Abduction Under 16 Abduction (Contravoning a Custody Order)	0	1	1	0	1
Abduction (Contravening a Custody Order)	0	0	1	1	0
Abduction (No Custody Order)	1	0	0	1	0
Other Violations Involving Violence or Threat of Violence	17	1.0	7	0	22
Robbery with Firearm	17	14	7	9	32
Robbery with Other Offensive Weapon	86	67	49	63	86
Robbery – Other	104	62	47	47	49
Extortion Criminal Haracement	70	33	38	28	33
Criminal Harassment	306	309	335	331	452
Intimidation of a Justice System Participant or a Journalist	3	1	0	2	2
Intimidation of a Non-Justice System Participant	62	0	20	1.4	70
Indecent/Harassing Communications	1202	59	20	14	78
Uttering Threats to Person	1283	1262	1253	1076	1316
Arson – Disregard for Human Life	2	2	0	1	0
Other Violent Violations	1	0	0	0	1
Obtaining Sexual Services for Consideration	1	0	0	1	0
Material Benefit from Sexual Services	0	0	0	1	0
Procuring	0	0	0	1	0
TOTAL	4342	4204	4010	3673	4495



Notes on Figure 1: Most Common Crimes against Person – 5 Year Comparison

In 2022, these five crimes accounted for 84.98% of all Crimes against Persons.

## **VICTIMS OF VIOLENCE**

TABLE 11: 2017 - 2021 VICTIMS OF VIOLENCE BY RELATIONSHIP TO ACCUSED

RELATIONSHIP TO ACCUSED	2022	2021	2020	2019	2018
Authority Figure	34	28	54	65	69
Boyfriend/Girlfriend	139	144	197	140	152
Business Relationship	54	38	58	61	65
Casual Acquaintance	321	334	388	352	332
Child	55	60	58	39	58
Criminal Relationship	15	17	14	13	17
Ex-Boyfriend/Ex-Girlfriend	131	129	176	176	182
Extended Family	20	42	43	31	32
Friend	88	109	139	100	98
Intimate Relationship – Other	94	79	102	74	80
Neighbor	51	61	70	46	47
Other Immediate Family	59	45	76	34	68
Parent/Guardian	140	111	145	154	116
Separated/Divorced	15	12	16	10	27
Spouse	63	65	86	85	90
Step-Child	3	9	5	11	6
Step-Parent Step-Parent	12	16	14	12	14
Stranger	1052	1013	1191	1146	1079
TOTAL	2346	2312	2832	2549	2532

NOTES ON TABLE 11: VICTIMS OF VIOLENCE – 5 YEAR COMPARISON BY RELATIONSHIP TO VICTIM

In 2022, the top reported relationship was Stranger - where the perpetrator is unknown to the victim prior to the assault - comprising 44.84% of all violent violations.

#### TABLE 12: 2021 - 2022 VICTIMS OF VIOLENCE BY RELATIONSHIP TO ACCUSED

VIOLATIONS CAUSING DEATH Murder, 1<sup>st</sup> Degree Manslaughter Attempted Murder SEXUAL ASSAULTS
Sexual Assault
Sexual Interference
Invitation to Sexual Touching
Sexual Exploitation

Sexual Exploitation per WT Disability Sex Explicit Material to Child – Intent

Arrangement Voyeurism

Non-Consensual Distribution of

Intimate Images

Aggravated Assault

Aggravated Assault
Assault with Weapon

Assault

**ASSAULTS** 

Unlawfully Causing Bodily Harm Assault against Peace/Police Officer Assault to Officer with Weapon Assault to Officer - Aggravated

Criminal Negligence Causing Bodily

Harm

Other Assaults

DEPRIVATION OF FREEDOM Kidnapping Sec. 279 (1A—C) Forcible Confinement Hostage-Taking

Abduction Under 14
Abduction (No Custody Order)
Abduction (Contravening a

Custody Order)

VIOLENCE or THREAT OF VIOLENCE

Robbery with Firearm

Robbery with Other Offensive Weapon

Robbery/Other Robbery

Extortion

Criminal Harassment Indecent Communications

**Uttering Threats** 

Arson – Disregard for Human Life

Intimidation of a Justice System Participant Intimidation of a Non-Justice Participant

	VIOLATIONS CA	AUSING DEATH	SEXUAL A	ASSAULTS	ASSA	ULTS	DEPRIVATION	OF FREEDOM	VIOLENCE of VIOL	THREAT OF ENCE
	2022	2021	2022	2021	2022	2021	2022	2021	2022	2021
Authority Figure	0	0	4	4	24	22	0	0	6	6
Boyfriend/Girlfriend	0	2	12	5	122	136	3	2	2	15
Business Relationship	0	0	7	0	40	32	0	0	7	12
Casual Acquaintance	0	0	25	36	244	264	3	4	49	56
Child	0	0	1	3	52	57	0	1	2	5
Criminal Relationship	0	0	3	0	10	16	0	0	2	2
Ex-Boyfriend/Ex-Girlfriend	0	0	24	29	88	86	2	1	17	31
Extended Family	0	0	6	12	14	29	0	0	0	4
Friend	1	0	19	20	66	86	1	0	1	13
Intimate Relationship – Other	0	0	7	7	83	74	3	4	1	14
Neighbor	0	0	1	2	44	54	0	0	6	16
Other Immediate Family	0	0	8	11	46	30	0	0	5	7
Parent/Guardian	1	0	12	12	112	94	1	1	14	11
Separated/Divorced	0	0	1	2	13	9	0	2	1	0
Spouse	0	1	2	3	56	60	3	2	2	7
Step-Child	0	0	0	2	2	6	0	0	1	1
Step-Parent	0	0	4	6	8	10	0	0	0	1
Stranger	1	0	115	119	770	819	7	5	159	165
TOTAL	3	3	251	273	1794	1884	23	22	275	366

Table 13: 2018 - 2022 VICTIMS OF VIOLENCE BY GENDER AND CLASSIFICATION

		2022			2021			2020			2019			2018	
	F	М	0	F	М	0	F	М	0	F	М	0	F	М	0
Classification															
Murder, 1st Degree	0	1	0	0	0	0	0	0	0	0	0	0	0	2	0
Murder, 2 <sup>nd</sup> Degree	0	0	0	1	2	0	0	1	0	1	2	0	0	0	0
Manslaughter	1	0	0	0	0	0	0	0	0	0	1	0	0	0	0
Attempted Murder	2	0	0	0	0	0	0	0	0	0	0	0	1	0	0
Criminal Negligence Causing Death	0	0	0	0	0	0	0	1	1	0	1	0	0	0	0
Conspiracy to Commit Murder	0	0	0	0	0	0	0	1	0	0	0	0	0	0	0
VIOLATIONS CAUSING DEATH	3	1	0	1	2	0	0	3	1	1	4	0	1	2	0
Aggravated Sexual Assault	0	0	0	0	0	0	0	0	0	0	0	0	0	0	0
Sexual Assault with a Weapon	3	0	0	1	0	0	1	0	0	1	1	0	0	0	0
Sexual Assault	191	34	3	197	30	1	193	23	4	170	31	2	161	16	1
Sexual Interference	6	4	0	15	4	0	9	0	2	11	3	0	5	3	0
Invitation to Sexual Touching	4	2	0	5	2	0	3	1	0	1	0	0	5	1	1
Sexual Exploitation	0	2	0	3	0	0	5	1	0	1	0	0	2	0	0
Sexual Exploitation of Person with Disability	0	0	0	0	0	0	1	0	0	0	0	0	1	0	0
Incest	0	0	0	1	3	0	1	0	0	0	0	0	0	0	0
Corrupting Morals of Child	0	0	0	0	0	0	0	0	1	0	0	0	0	0	0
Sex Explicit Material to Child – Intent	0	0	0	0	1	0	1	0	0	1	0	0	0	0	0
Non-Consensual – Intimate Image	25	17	1	28	4	1	26	2	0	14	7	0	19	0	0
Luring a Child Via Computer	1	0	0	28	0	0	0	0	0	4	0	0	0	0	0
Arrangement – Sexual Offence Against Child	4	1	0	7	0	0	3	1	0	4	0	0	3	1	0
Anal Intercourse	0	0	0	0	0	0	0	0	0	0	0	0	0	0	0
Voyeurism	1	1	0	0	0	0	1	0	0	2	0	0	0	0	0
SEXUAL ASSAULTS	235	61	4	259	44	2	244	28	7	209	42	2	196	21	2
Aggravated Assault	11	12	0	5	11	0	6	11	0	0	7	0	7	9	0
Assault with a Weapon	131	173	1	125	173	0	157	160	3	109	156	4	88	158	0
Assault	717	740	4	816	839	4	782	745	30	732	709	18	739	705	21
Unlawfully Causing Bodily Harm	0	0	0	0	0	0	1	0	0	0	0	0	0	0	0
Discharge a Firearm with Intent	2	5	0	2	0	0	1	2	0	0	1	0	1	3	0
Using Firearm (or imitation)	1	4	0	6	9	0	1	4	0	0	1	0	1	0	0
Pointing a Firearm	7	7	0	2	3	0	2	2	0	2	5	0	5	4	0
Assault Against a Peace/Public Officer	22	53	0	38	54	0	39	90	0	38	58	0	23	64	1
Assault to Peace/Public Officer – Weapon	1	3	0	17	42	0	3	14	0	4	5	0	5	8	0
Assault to Peace/Public Officer - Aggravated	0	0	0	0	1	0	1	0	0	0	0	0	0	0	0
	3	3	0	0	0	0	0	0	0	0	0	0	0	0	0
Criminal Negligence Causing Bodily Harm	15	12	0	23	16	0	21	11	1	21	18	2	17	9	1
Other Assaults ASSAULTS	910	1012	5	1034	1148	4	1014	1039	34	906	960	23	886	960	23
Kidnapping Sec 279 (1A-C)	2	0	0	1	2	0	2	0	0	0	1	0	0	1	0
Forcible Confinement	19	10	1	17	1	0	28	6	0	24	1	0	29	7	0
	0	0	0	0	0	0	1	1	0	0	0	0	29	0	0
Hostage-Taking	_	0	0	0	0	0	0			3	_				0
Abduction Under 14	0	0	0	1	1	0	0	1	0	0	0	0	1	0	0
Abduction Under 16							_			1					
Abduction (Contravening a Custody Order)	0	0	0	0	0	0	0	1	0		0	0	0	0	0
Abduction (No Custody Order)	0	0	0	0	0	0	0	0	0	1	2	0	0	0	0
DEPRIVATION OF FREEDOM	23	10	1	19	4	0	31	10	0	29	5	0	33	8	0
Robbery with Firearm	5	10	1	3	5	0	3	3	0	1	0	0	7	7	0
Robbery with Other Offensive Weapon	15	50	0	8	16	0	8	13	0	12	22	0	12	22	0
Other Robbery	15	67	0	12	11	0	7	13	1	9	12	0	15	15	0
Extortion	9	41	0	0	4	0	1	3	0	1	1	0	2	1	0
Intimidation of a Justice System Participant or	1	1	0	0	0	0	0	0	0	0	0	0	1	0	0
Journalist	1	0	0	0	0	0	0	0	0	0	0	0	0	0	
Intimidation of a Non-Justice Participant	1	0	0	0	0	0	0	0	0	0	0	0	0	0	0
Criminal Harassment	169	66	1	8	8	0	15	7	0	24	5	0	41	5	0
Indecent Communication	30	10	0	5	1	0	1	2	0	1	0	0	10	0	0
Uttering Threats to Person	167	68	1	170	169	0	215	167	2	156	147	1	149	145	0
Procuring	0	0	0	0	0	0	0	0	0	1	0	0	0	0	0
Arson – Disregard for Human Life	2	7	0	0	0	0	0	0	0	0	0	0	0	0	0
VIOLENCE or THREAT OF VIOLENCE	414	320	3	207	214	6	250	208	3	205	187	1	237	195	0
Total Victim Violations	1585	1404	13	1521	1412	12	1539	1288	45	1350	1198	27	1353	1186	25
Total Victims of Violence (Primary)	1237	1287	11	1205	1115	4	1235	1112	42	1112	1041	27	924	826	1

Total Victim Violations is the total number of offences which have been reported by a victim in an incident.

For example, one male may be a victim of a Robbery with Firearm and Assault and one female may be a victim of Assault and Uttering Threats to a Person.

Total Count = 1 male victim reporting 2 offences.

= 1 female victim reporting 2 offences.

Total Victim Violations = 4 Total Victims of Violence = 2

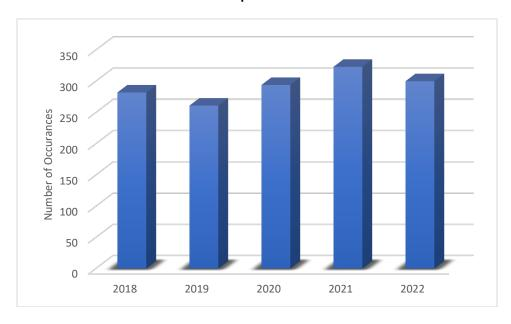
Victims of Violence can be victims of more than one violent offence.

Table 14: 2022 VICTIMS OF VIOLENCE BY AGE. GENDER AND CLASSIFICATION

Classification  Murder 1st Degree  Manslaughter  Criminal Negligence Causing Death  Other Related Offenses Causing Death  Attempted Murder  VIOLATIONS CAUSING DEATH  Sexual Assault — Weapon  Sexual Assault  Sexual Interference	F 0 0 0 0 0 0 0 0 0 0 0 0 0 0 0 0 0 0 0	M 0 0 0 0 0 0 0	<b>F</b> 0 0	- <b>29</b> M 0	<b>F</b>	-49 M	F	-64 M	F	64 M	F	Other*	0
Murder 1st Degree  Manslaughter  Criminal Negligence Causing Death  Other Related Offenses Causing Death  Attempted Murder  VIOLATIONS CAUSING DEATH  Sexual Assault – Weapon  Sexual Assault	0 0 0 0 0	0 0 0	0	0			•				-		
Manslaughter Criminal Negligence Causing Death Other Related Offenses Causing Death Attempted Murder VIOLATIONS CAUSING DEATH Sexual Assault – Weapon Sexual Assault	0 0 0 0	0			0								
Criminal Negligence Causing Death Other Related Offenses Causing Death Attempted Murder VIOLATIONS CAUSING DEATH Sexual Assault – Weapon Sexual Assault	0 0 0	0	0		_	1	0	0	0	0	0	0	0
Other Related Offenses Causing Death Attempted Murder VIOLATIONS CAUSING DEATH Sexual Assault – Weapon Sexual Assault	0 0 <b>0</b>			0	0	0	1	0	0	0	0	0	0
Attempted Murder  VIOLATIONS CAUSING DEATH  Sexual Assault – Weapon  Sexual Assault	0 <b>0</b>	0	0	0	0	0	0	0	0	0	0	0	0
VIOLATIONS CAUSING DEATH  Sexual Assault – Weapon  Sexual Assault	0	-	0	0	0	0	0	1	0	0	0	0	0
Sexual Assault – Weapon Sexual Assault		0	1	0	0	0	0	0	1	0	0	0	0
Sexual Assault		0	1	0	0	1	1	1	1	0	0	0	0
	2	0	0	0	1	0	0	0	0	0	0	0	0
Sexual Interference	58	11	54	8	58	7	5	3	4	3	12	2	3
	6	4	0	0	0	0	0	0	0	0	0	0	0
Invitation to Sexual Touching	4	2	0	0	0	0	0	0	0	0	0	0	0
Sexual Exploitation	0	2	0	0	0	0	0	0	0	0	0	0	0
Sexual Exploitation - WT Disability	0	0	0	0	0	0	0	0	0	0	0	0	0
Incest	0	0	0	0	0	0	0	0	0	0	0	0	0
Luring a Child Via Computer	1	0	0	0	0	0	0	0	0	0	0	0	0
Arrangement	4	1	0	0	0	0	0	0	0	0	0	0	0
Non-Consensual – Intimate Image	5	4	9	9	7	0	2	1	0	1	2	2	1
Voyeurism	0	1	0	0	1	0	0	0	0	0	0	0	0
Sexually Explicit Material to Child with	0	0	0	0	0	0	0	0	0	0	0	0	0
Intent SEXUAL ASSAULTS	80	25	63	17	67	7	7	4	4	4	14	4	4
Aggravated Assault	1	1	5	0	5	6	0	4	0	1	0	0	0
Assault with a Weapon	7	17	38	44	68	68	10	31	6	5	2	8	1
Assault	101	108	159	180	297	246	94	108	26	42	40	56	4
Unlawfully Causing Bodily Harm	0	0	0	0	0	0	0	0	0	0	0	0	0
Discharge Firearm with Intent	0	0	1	2	1	2	0	1	0	0	0	0	0
Using a Firearm	0	0	1	3	0	1	0	0	0	0	0	0	0
Pointing a Firearm	1	1	3	4	2	2	0	0	0	0	1	0	0
	0	0	7	10	5	8	1	2	1	0	8	33	0
Assault Against a Peace/Public Officer  Assault Against Peace Officer – Weapon	0	0	0	0	0	1	0	0	0	0	1	2	0
Criminal Negligence Causing Bodily	2	3		•	U	1	U	•	U	Ů	0	2	U
Harm	2	,	1	0	0	0	0	0	0	0	O	0	0
Other Assaults	0	0	3	3	7	4	3	3	2	1	0	1	0
ASSAULTS	112	130	218	246	385	338	108	149	35	49	52	100	5
Kidnapping Sec 279 (1A-C)	2	0	0	0	0	0	0	0	0	0	0	0	0
Forcible Confinement	1	0	7	4	11	3	0	1	0	0	0	2	1
Hostage Taking	0	0	0	0	0	0	0	0	0	0	0	0	0
Abduction Under 14	1	0	0	0	1	0	0	0	0	0	0	0	0
Abduction Under 16	0	0	0	0	0	0	0	0	0	0	0	0	0
Abduction (Contrary to Custody Order)	0	0	0	0	0	0	0	0	0	0	0	0	0
DEPRIVATION OF FREEDOM	0	0	7	4	12	3	0	1	0	0	0	0	1
Robbery with Firearm		0	1	4	3	5	0	1	0	0	1		0
Robbery with Other Offensive Weapon	0	3	7	25	3	15	5	7	0	0	0	0	0
Other Robbery	1	5	7	32	5	15	1	6	3	2	0	7	0
Extortion	1	5	4	27	1	4	2	3	1	0	0	2	0
Criminal Harassment	6	4	48	12	72	23	22	17	11	5	10	5	1
Indecent Communication (formerly Harassing Phone Calls)	1	0	10	0	14	3	1	3	0	2	4	2	0
Uttering Threats to Person	4	4	48	12	73	24	21	18	10	5	11	5	1
Intimidation of a Non-Justice Participant	0	0	0	0	1	0	0	0	0	0	0	0	0
Intimidation of a Justice System Participant or Journalist	0	0	0	0	1	1	0	0	0	0	0	0	0
Arson – Disregard for Human Life	0	0	0	1	2	2	0	2	0	2	0	0	0
VIOLENCE or THREAT OF VIOLENCE	13	21	125	113	175	92	52	57	25	16	26	21	2
Total Victims of Violence	209	176	414	380	639	441	168	212	65	69	92	127	12

<sup>\*</sup>Other denotes where Gender and/or Date of Birth is not specified or the age is less than or equal to 0 years of age. Total Victim Violations is the total number of offences which have been reported by a victim in an incident.

FIGURE 2: 2018 - 2022 Reported Sexual Assaults



#### NOTES ON FIGURE 2: 2018 - 2022 REPORTED SEXUAL ASSAULTS

Reported Sexual Assaults includes the following: Aggravated Sexual Assault, Sexual Assault with a Weapon, Sexual Assault, Sexual Interference, Invitation to Sexual Touching, Sexual Exploitation, Incest, Corrupting the Morals of a Child, Luring a Child via Computer, Sexual Explicit Material to Child with Intent, Voyeurism, Anal Intercourse, and Non-Consensual Distribution -Intimate Image.

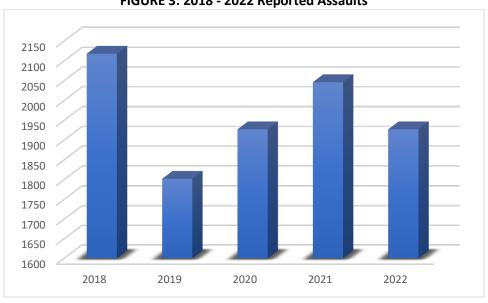


FIGURE 3: 2018 - 2022 Reported Assaults

### Notes on Figure 3: 2018 - 2022 Reported Assaults

Reported Assaults includes the following: Aggravated Assault, Assault with a Weapon, Assault, Unlawfully Causing Bodily Harm, Discharge Firearm with Intent, Using Firearm in Commission of Offence, Pointing a Firearm, Assault against a Peace/Public Officer, Assault against a Peace Officer with Weapon, Criminal Negligence Causing Bodily Harm, and Other Assaults.

## **ROBBERIES**

**Table 15: ROBBERIES BY CLASSIFICATION** 

CLASSIFICATION	COUNT	CLEARED BY CHARGE
Robbery – With Firearm	17	11
Robbery – With Other Offensive Weapon	86	34
Other Robbery	106	49
TOTAL	209	94

### NOTES ON TABLE 15: 2022 ROBBERIES BY CLASSIFICATION

Robbery – Other Offensive Weapon comprised 41.15% of all total robberies with 39.53% of these cleared by way of charge. Figure 4 shows an overall break down of all Robberies in 2022.

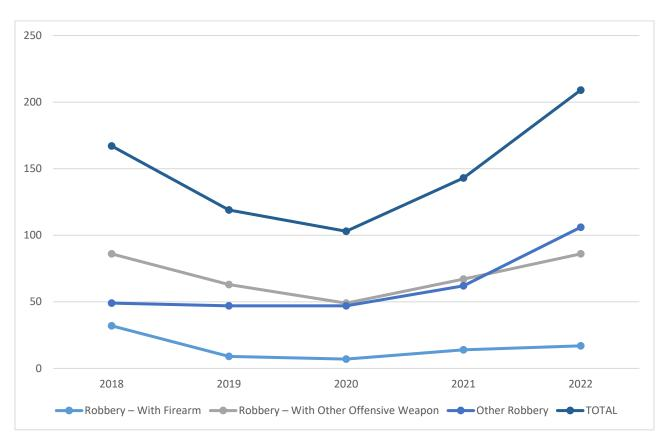
**TABLE 16: 2018 - 2022 ROBBERIES BY CLASSIFICATION** 

CLASSIFICATION	2022	2021	2020	2019	2018
Robbery – With Firearm	17	14	7	9	32
Robbery – With Other Offensive Weapon	86	67	49	63	86
Other Robbery	106	62	47	47	49
TOTAL	209	143	103	119	167

NOTES ON TABLE 16: 2018 - 2022 ROBBERIES BY CLASSIFICATION

In 2022, the total number of reported Robberies increased from 2021 by 46.15%.

FIGURE 4: 2018 - 2022 ROBBERIES BY CLASSIFICATION



**TABLE 17: ROBBERIES BY DISTRICT** 

DISTRICT	COUNT	PERCENTAGE (%)
Northeast Avalon	206	98.57
Corner Brook	3	1.43
Labrador	0	0
TOTAL	209	100

### NOTES ON TABLE 17: ROBBERIES BY DISTRICT

In 2022, the Northeast Avalon District saw 98.56% of all Robberies. This is not surprising, as it is the largest of the three districts.

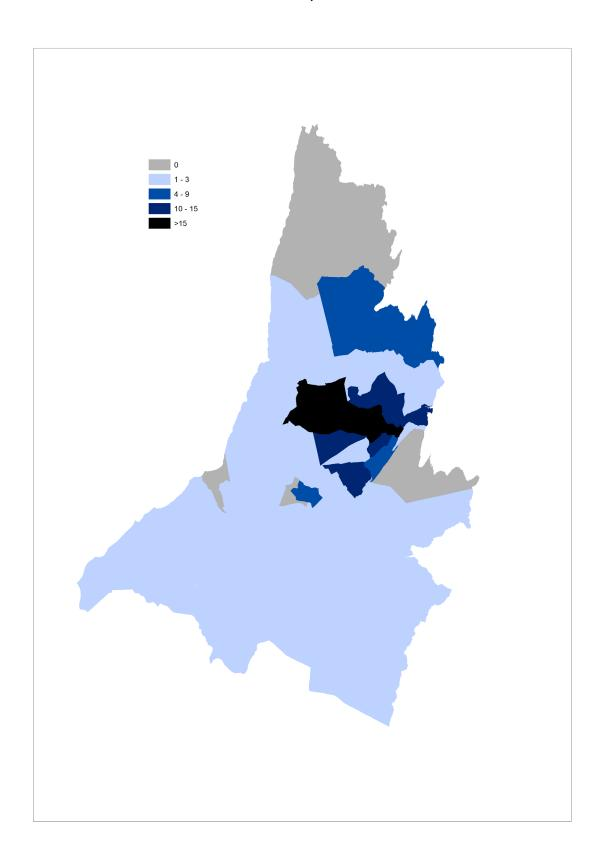
**TABLE 18: ROBBERIES BY MUNICIPALITY** 

MUNICIPALITY	TOTAL	
St. John's	180	
Mount Pearl	12	
Corner Brook	3	
Conception Bay South	4	
Paradise	5	
Portugal Cove-St. Phillips	1	
Torbay	3	
Logy Bay-Middle Cove-Outer Cove	1	
Petty Harbour-Maddox Cove, Bauline, Flatrock, Torbay, Pouch Cove,	0	
Churchill Falls, Wabush, Outside Jurisdiction, Labrador City		
TOTAL	209	

### NOTES ON TABLE 18: ROBBERIES BY MUNICIPALITY

The largest percentage of reported Robberies was in St. John's at 86.12%.

## MAP 2: 2022 ROBBERIES, NORTHEAST AVALON



## **CRIMES AGAINST PROPERTY**

**TABLE 19: CRIMES AGAINST PROPERTY – ALL JURISDICTIONS** 

CLASSIFICATION	COUNT
Mischief	2364
Shoplifting under \$5000	2345
Theft under \$5000 – Other	1362
Fraud	1042
Break and Enter – Residential	579
Theft under \$5000 from Motor Vehicle	
Motor Vehicle Theft	411
Break and Enter – Commercial	
Break and Enter – Other	157
Theft under \$5000 - Electricity, Gas, or Telecommunications	
Possession of Stolen Goods under \$5000	60
Theft over \$5000 – Other	59
Theft of Plate Validation under \$5000	52
Possession of Stolen Goods over \$5000	49
Theft over \$5000 – Electricity, Gas, or Telecommunications	44
Theft under \$5000 – Bicycle	41
Theft Over – Property with Serial Number	33
Break and Enter – Home Invasion	32
Shoplifting over \$5000	31
Theft under \$5000 – Serial Number	29
Arson	23
Theft Over - from Motor Vehicle	21
Identity Fraud	19
Identity Theft	16
Theft Over – Plate Validation	10
Break and Enter - Firearms	4
Break and Enter – Cottage and Seasonal Residence	
Theft Under \$5000 – Bicycle with Serial Number	3
Theft Over - Bicycle	
Trafficking in Stolen Goods Under \$5000	
Mischief to Religious Property Motivated by Hate	
Transferring of Stolen Goods under \$5000	1
TOTAL	9803

TABLE 20: 2018 - 2022 CRIMES AGAINST PROPERTY - ALL JURISDICTIONS

CLASSIFICATION	2022	2021	2020	2019	2018
CRIMINAL CODE					
Arson	23	23	13	12	17
Break and Enter – Commercial	308	178	188	211	268
Break and Enter – Residential	579	502	477	651	720
Break and Enter – Other	157	104	116	173	212
Break and Enter – Firearms	4	1	0	1	3
Break and Enter – Home Invasion	32	40	35	26	43
Break and Enter – Cottage and Seasonal Residence	3	6	6	8	12
Theft Over \$5000 – Bicycle	3	1	1	1	1
Theft Over \$5000 – Electricity, Gas or Telecommunications	44	52	24	45	80
Theft Over \$5000 – Other	59	45	51	62	74
Theft Over \$5000 from a Motor Vehicle	21	24	20	12	19
Theft Over \$5000 – Serial Number	33	18	10	19	13
Theft of Plate Validation over \$5000	10	6	7	10	16
Motor Vehicle Theft	411	240	294	219	311
Theft Under \$5000 – Bicycle	41	44	38	55	50
Theft Under \$5000 – Bicycle with Serial Number	3	3	0	0	4
Theft Under \$5000 – Electricity, Gas or Telecommunications	149	97	29	92	90
Theft Under \$5000 – Other	1362	918	963	1377	1609
Theft Under \$5000 from a Motor Vehicle	548	383	660	422	584
Theft Under \$5000 – Serial Number	29	77	100	122	122
Theft of Plate Validation under \$5000	52	45	61	61	152
Shoplifting over \$5000	31	33	25	43	57
Shoplifting under \$5000	2345	1489	922	1771	1786
Possession of Stolen Goods over \$5000	49	17	16	18	25
Transferring of Stolen Goods under \$5000	1	0	0	1	0
Possession of Stolen Goods under \$5000	60	68	69	96	123
Fraud	1042	948	959	1055	1250
Identity Fraud	19	15	10	17	18
Identity Theft	16	21	6	12	15
Mischief	2364	1806	2223	1701	2068
Mischief to Religious Property Motivated by Hate	2	1	0	1	0
Trafficking in Stolen Goods Under \$5000	3	0	2	1	0
TOTAL	9803	7205	7325	8295	9742

Notes on Table 20: 2018 - 2022 Crimes Against Property – All Jurisdictions

Table 20 shows that in comparison to 2021, there was an increase in Crimes against Property in 2022 by 36.06%.

# **BREAK AND ENTER**

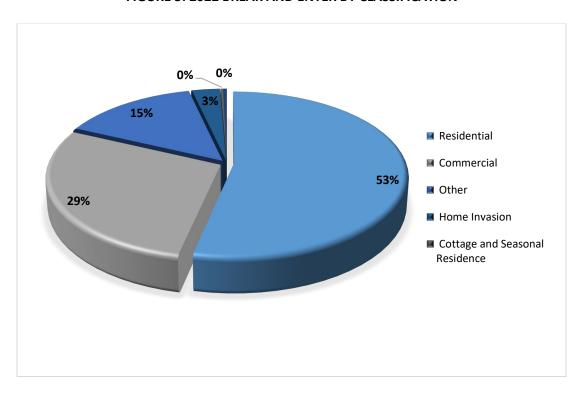
**TABLE 21:2022 BREAK AND ENTER BY CLASSIFICATION** 

CLASSIFICATION	COUNT	CLEARED BY CHARGE
Break and Enter - Residential	577	67
Break and Enter - Commercial	308	57
Break and Enter - Other	156	26
Break and Enter - Home Invasion	32	11
Break and Enter - Cottage and Seasonal Residence	3	0
Break and Enter - Firearms	4	0
TOTAL	1080	161

NOTES ON TABLE 21: 2022 BREAK AND ENTER BY CLASSIFICATION

In 2022, Break and Enter - Residential made up 53.46% of all reported Break and Enters. We also see that 14.87% of all Break and Enters were cleared by way of charge.

FIGURE 5: 2022 BREAK AND ENTER BY CLASSIFICATION



800 700 600 500 400 300 200 100 2018 2019 2020 2021 2022 --- Commercial ---- Residential Other Firearms Home Invasion Cottage and Seasonal Residence

FIGURE 6: 2018 - 2022 BREAK AND ENTER

**TABLE 22: 2022 BREAK AND ENTER BY DISTRICT** 

DISTRICT	COUNT	PERCENTAGE (%)
Northeast Avalon	998	92.41
Corner Brook	70	6.48
Labrador	12	1.11
TOTAL	1080	100

NOTES ON TABLE 22: 2022 BREAK AND ENTER BY DISTRICT

92.43% of all reported Break and Enters were committed in the Northeast Avalon District.

**TABLE 23: 2022 BREAK AND ENTER BY MUNICIPALITY** 

MUNICIPALITY	COUNT	PERCENTAGE (%)
St. John's	765	70.83
Mount Pearl	97	8.98
Corner Brook	70	6.48
Paradise	48	4.44
Conception Bay South	36	3.33
Portugal Cove – St. Phillips	16	1.48
Torbay	16	1.48
Pouch Cove	9	0.83
Labrador City	7	0.65
Logy Bay – Middle Cove – Outer Cove	6	0.56
Churchill Falls	4	0.37
Petty Harbour – Maddox Cove	3	0.28
Wabush	1	0.09
Bauline	1	0.09
Flatrock	1	0.09
TOTAL	1080	100

### NOTES ON TABLE 23: 2022 BREAK AND ENTER BY MUNICIPALITY

St. John's was the municipality with the most Break and Enters in 2022 with 765 out of a total 1080 RNC jurisdiction wide, totaling 70.83%. Mount Pearl and Corner Brook had the second and third largest amounts of Break and Enters with 8.98%, and 7.32% of the total respectively.

**TABLE 24: 2022 BREAK AND ENTER OFFENDERS CHARGED BY GENDER** 

ROLE	MALE	FEMALE	TOTAL
Adult Charged	147	21	168
Youth Charged	6	1	7
TOTAL	153	22	175

### NOTES ON TABLE 24: 2022 BREAK AND ENTER BY GENDER

Adult males comprised the largest proportion of Break and Enter Offenders, at 84% of the total charged.

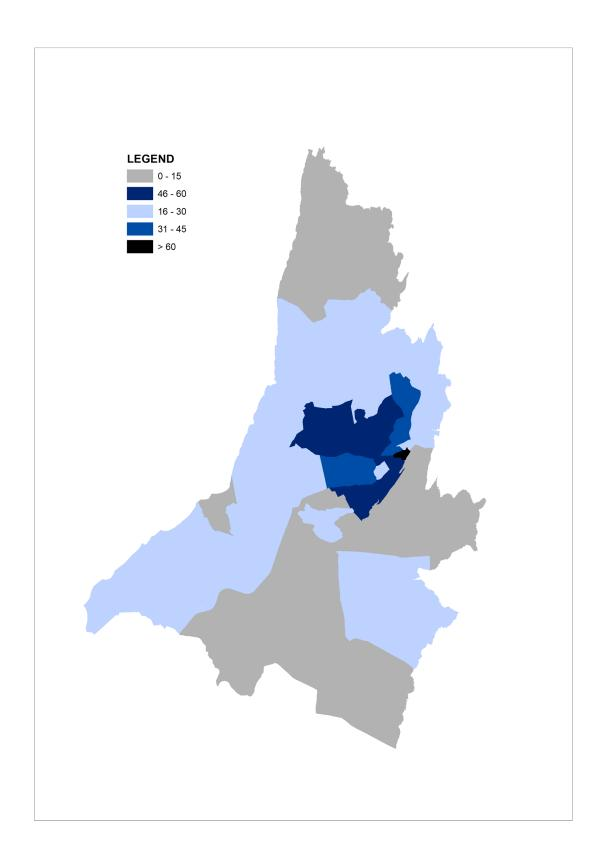
**TABLE 25: 2022 BREAK AND ENTER BY AGE** 

	CHAF	TOTAL	
AGE	Male	Female	IOIAL
Under 18	6	1	7
18-24	5	2	7
25-29	31	4	35
30-44	83	14	97
45-59	24	1	25
60 and Over	4	0	4
TOTAL	153	22	175

NOTES ON TABLE 25: 2022 BREAK AND ENTER OFFENDERS BY AGE

In 2022, we see that the predominant age category for charged is 30-44, totaling 55.43%.

MAP 3: 2022 BREAK AND ENTERS, NORTHEAST AVALON



# **MOTOR VEHICLE THEFT**

**TABLE 26: 2022 MOTOR VEHICLE THEFT BY CLASSIFICATION** 

CLASSIFICATION	2022	CLEARED BY CHARGE
Motor Vehicle Theft	411	62

NOTES ON TABLE 26: 2022 MOTOR VEHICLE THEFT BY CLASSIFICATION

In 2022 there was a reported 411 Motor Vehicle Thefts resulting in 15.09% being cleared by charge.

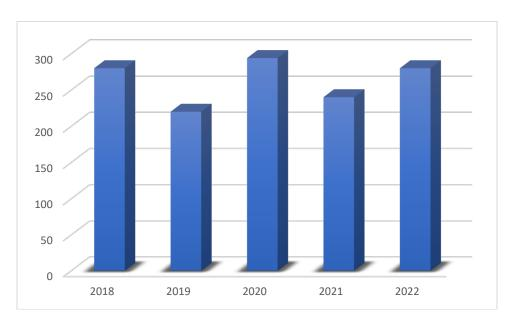
TABLE 27: 2018 - 2022 MOTOR VEHICLE THEFT

CLASSIFICATION	2022	2021	2020	2019	2018
Motor Vehicle Theft	411	240	294	220	280

NOTES ON TABLE 27: 2018 - 2022 MOTOR VEHICLE THEFT

In 2022, there was an increase in Motor Vehicle Theft by 71.25% compared to 2021.

FIGURE 7: 2018 - 2022 MOTOR VEHICLE THEFT



**TABLE 28: 2022 MOTOR VEHICLE THEFT BY DISTRICT** 

DISTRICT	COUNT	PERCENTAGE (%)
Northeast Avalon	374	91
Corner Brook	34	8.27
Labrador	2	0.49
Outside Jurisdiction	1	0.24
TOTAL	411	100

NOTES ON TABLE 28: 2022 MOTOR VEHICLE THEFT BY DISTRICT

In 2022, the Northeast Avalon District had 91% of all reported motor vehicle thefts while Corner Brook and Labrador had 8.27% and 0.49%, respectively. One instance of Motor Vehicle Theft was also reported accounting for 0.24% of all cases.

**TABLE 29: 2022 MOTOR VEHICLE THEFT BY MUNICIPALITY** 

MUNICIPALITY	COUNT	PERCENTAGE (%)
St. John's	283	68.85
Corner Brook	34	8.27
Mount Pearl	28	6.81
Paradise	20	4.87
Conception Bay South	15	3.65
Torbay	14	3.41
Portugal Cove – St. Phillips	5	1.22
Logy Bay – Middle Cove – Outer Cove	3	0.73
Pouch Cove	3	0.73
Flatrock	3	0.73
Labrador City	1	0.24
Wabush	1	0.24
Outside Jurisdiction	1	0.24
Petty Harbour – Maddox Cove	0	0
Churchill Falls	0	0
Bauline	0	0
TOTAL	411	100

### NOTES ON TABLE 29: 2022 MOTOR VEHICLE THEFT BY MUNICIPALITY

St. John's was the municipality with the most Motor Vehicle Theft, with a total number reported of 284, over eight times that of the second most common municipality, Corner Brook, with 34 motor vehicle thefts. There were no reported motor vehicle thefts in Petty Harbour – Maddox Cove, Churchill Falls, or Bauline.

**TABLE 30: 2022 MOTOR VEHICLE THEFTS BY GENDER OF CHARGED** 

ROLE	MALE	FEMALE
Adult Charged	47	6
Youth Charged	4	1
TOTAL	51	7

Notes on Table 30: 2022 Motor Vehicle Thefts by Gender of Charged

As with Break and Enter offenders, males were reported to commit and charged more often than females.

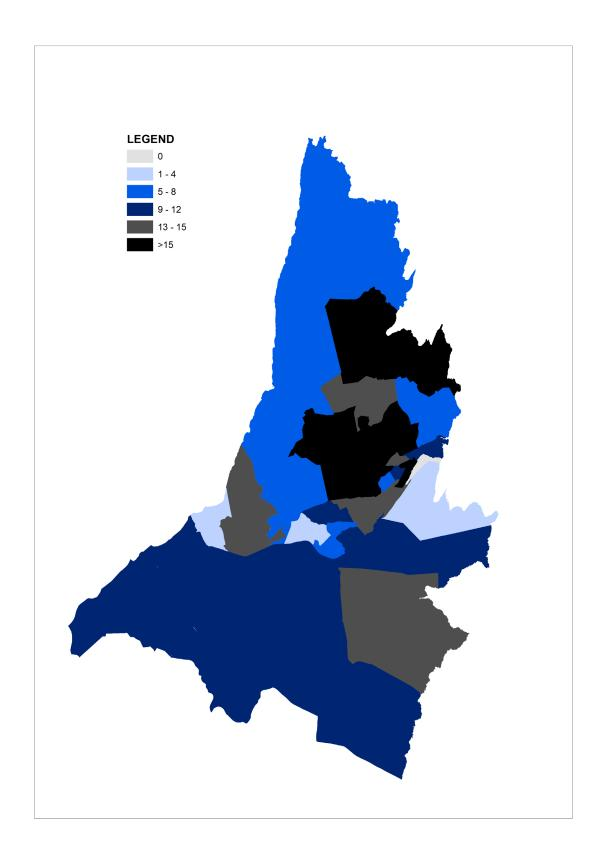
**TABLE 31: 2022 MOTOR VEHICLE THEFT BY AGE OF CHARGED** 

AGE	CHARGED		
AGE	Male	Female	
Under 18	4	1	
18-24	2	0	
25-29	9	2	
30-44	26	4	
45-59	10	0	
60 and Over	0	0	
TOTAL	51	7	

NOTES ON TABLE 31: 2022 MOTOR VEHICLE THEFT BY AGE OF CHARGED

In 2022, 53.57% of all reported Motor Vehicle Theft charges were attributed to individuals, male and female, between the ages of 30 and 44.

## MAP 4: 2022 MOTOR VEHICLE THEFT, NORTHEAST AVALON



# **TRAFFIC**

TABLE 32: 2022 COLLISIONS/ACCIDENTS BY OFFENCE CLASSIFICATION

CLASSIFICATION	NUMBER OF TRAFFIC VIOLATIONS
Collisions – Property Damage	1688
Collisions – Non-Fatal	660
Collisions – Non-Reportable Property Damage	267
Collisions – Fatal	8
TOTAL	2623

NOTES ON TABLE 32: COLLISIONS BY OFFENCE CLASSIFICATION 2022

In 2022, Property Damage was the most common classification of collision with 1688 of the total 2623 incidents. That is, 64.35% of all collisions for 2022.

FIGURE 8: 2022 COLLISIONS BY CLASSIFICATION

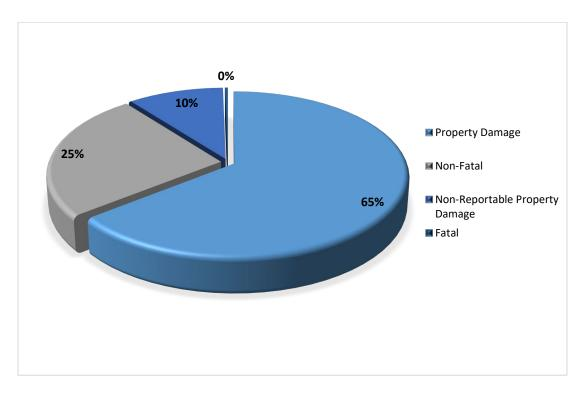


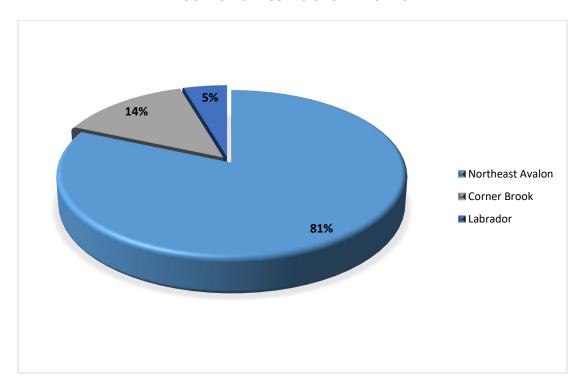
TABLE 33:2022 COLLISIONS/ACCIDENTS BY DISTRICT

DISTRICT	REPORTS				
DISTRICT	PROPERTY DAMAGE	NON-REPORTABLE PROPERTY DAMAGE	NON-FATAL	FATAL	TOTAL
Northeast Avalon	1339	195	590	7	2131
Corner Brook	246	60	57	1	364
Labrador	98	12	11	0	121
TOTAL	1688	267	660	8	2623

NOTES ON TABLE 34: 2022 COLLISIONS/ACCIDENTS BY DISTRICT

As expected, the Northeast Avalon District had the largest percentage of collisions, with 81.24%. Corner Brook saw 13.88% of all collisions and Labrador had 4.61% of total collisions. This is presented in Figure 9.

**FIGURE 9: 2022 COLLISIONS BY DISTRICT** 



**TABLE 34: 2022 COLLISIONS BY MUNICIPALITY** 

MUNICIPALITY	COUNT
St. John's	1461
Corner Brook	364
Mount Pearl	261
Conception Bay South	174
Paradise	151
Labrador City	100
Torbay	34
Portugal Cove – St. Phillips	28
Wabush	21
Logy Bay – Middle Cove – Outer Cove	12
Churchill Falls	7
Petty Harbour – Maddox Cove	4
Flatrock	3
Pouch Cove	2
Bauline	1
TOTAL	2623

NOTES ON TABLE 34: 2022 COLLISIONS BY MUNICIPALITY

St. John's was the municipality that saw the largest number of collisions in 2022 with a total count of 1461. Corner Brook and Mount Pearl followed behind with 364 and 261 total collisions, respectively.

**TABLE 35: 2022 IMPAIRED DRIVING REPORTS** 

CLASSIFICATION	TOTAL REPORTS	CLEARED BY CHARGE
Impaired (Low Blood Concentration) Motor Vehicle/Vessel/Aircraft	0	0
Driving Under Influence of Alcohol Causing Death	1	1
Driving Under the Influence of Alcohol & Drugs Causing Death	0	0
Driving Under the Influence of Drugs Causing Death	0	0
Driving Under the Influence of Unspecified Causing Death	0	0
Driving under Influence of Alcohol Causing Bodily Harm	1	0
Driving Under the Influence of Alcohol and Drugs Causing Bodily Harm	1	0
Driving Under the Influence of Drugs Causing Bodily Harm	0	0
Driving Under the Influence of an Unspecified Causing Bodily Harm	0	0
Impaired by Alcohol - Operation Of Motor Vehicle / Vessel / Aircraft Over 80 Mg.	279	195
Impaired by Alcohol and Drugs - Operation of Motor Vehicle / Vessel / Aircraft	130	55
Impaired by Drugs - Operation Of Motor Vehicle / Vessel / Aircraft	70	31
Impaired by Unspecified - Operation of Motor Vehicle / Vessel / Aircraft	149	14
Failure Or Refusal to Comply with Demand - Alcohol	30	30
Failure Or Refusal to Comply with Demand - Alcohol & Drugs	12	12
Failure Or Refusal to Comply with Demand - Drugs	7	6
Failure Or Refusal to Comply with Demand - Unspecified	4	4
Failure Or Refusal to Comply with Demand Causing Bodily Harm - Alcohol	0	0
Failure or Refusal to Comply with Demand Causing Bodily Harm - Alcohol & Drugs	0	0
Failure or Refusal to Comply with Demand Causing Bodily Harm - Drugs	0	0
Failure or Refusal to Comply with Demand Causing Bodily Harm - Unspecified	0	0
Failure Or Refusal to Comply with Demand Causing Death - Alcohol	0	0
Failure Or Refusal to Comply with Demand Causing Death - Alcohol and Drugs	0	0
Failure Or Refusal to Comply with Demand Causing Death - Drugs	0	0
Failure Or Refusal to Comply with Demand Causing Death - Unspecified	0	0
TOTAL	684	348

### NOTES ON TABLE 35: 2022 IMPAIRED DRIVING REPORTS

In 2022 the most common impaired driving offence was impaired by Alcohol - Operation of Motor Vehicle / Vessel / Aircraft over 80 Mg. with 40.79% of all impaired driving reports.

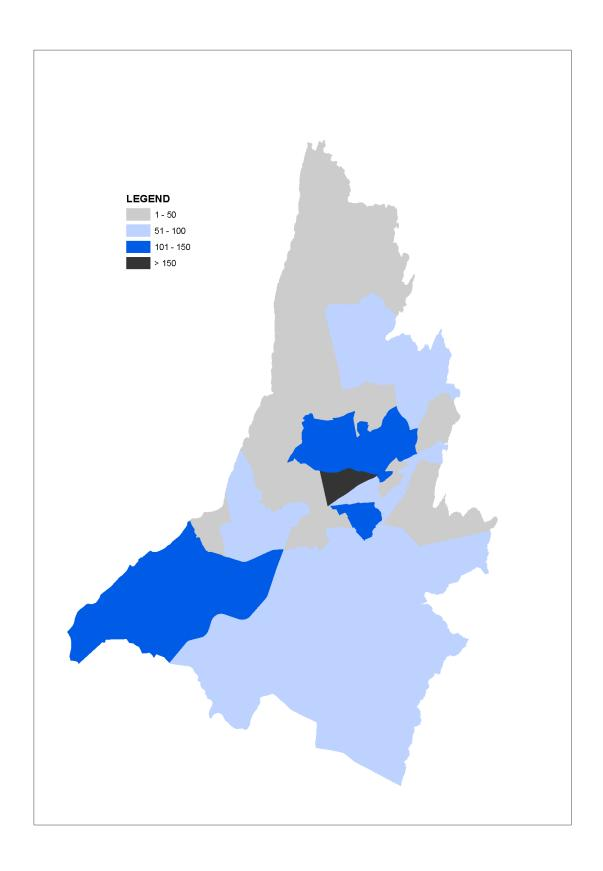
### **TABLE 36: 2022 HIGHWAY TRAFFIC ACT VIOLATIONS**

CLASSIFICATION	COUNT			
CLASSIFICATION	Northeast Avalon	Corner Brook	Labrador	Total
Other Moving Traffic Violation	7054	2087	970	10111
Parking Violation	237	759	15	1011
Driver's License Seizure	1	0	1	2
Roadside Suspension	243	25	32	300
Other Traffic – Written Warning	18	0	0	18
Checkstop Program	1	23	4	28
Insurance Coverage Violation	534	104	22	660
Dangerous Goods Check	0	0	0	0
TOTAL	8088	2998	1044	12130

NOTES ON TABLE 36: 2022 HIGHWAY TRAFFIC ACT VIOLATIONS

Most of all Highway Traffic Act Violations were Other Moving Violations at 83.34%, followed by Parking Violations at 8.33%.

## MAP 5: 2022 MOTOR VEHICLE COLLISIONS, NORTHEAST AVALON



**TABLE 37: 2022 COLLISIONS - TOP 10 STREETS** 

STREET NAME	TOTAL COLLISIONS
Topsail Road	233
Kenmount Road	132
Torbay Road	116
Trans-Canada Highway	100
Portugal Cove Road	81
Prince Philip Drive	78
Commonwealth Avenue	58
Elizabeth Avenue	50
Pitts Memorial Drive	50
O'Connell Drive	48
TOTAL	946

NOTES ON TABLE 37: 2022 TOP STREETS FOR COLLISIONS

Topsail Road was the most prominent street for collisions in 2022 with 233 collisions.

**TABLE 38: 2022 10 MOST FREQUENT INTERSECTIONS FOR COLLISIONS** 

INTERSECTION	COUNT
Allandale Rd at Prince Philip Dr	20
Majors Pth at Portugal Cove Rd	13
Torbay Rd at Newfoundland Dr	12
Kenmount Rd at Newfoundland Dr	11
Commonwealth Av at Topsail Rd	11
Stavanger Drive at Aberdeen Av	10
Torbay Rd at MacDonald Dr	10
Portugal Cove Road at Prince Philip Dr	9
New Cove Rd at Elizabeth Av	9
Kenmount Rd at Bruce St	8
TOTAL	113

NOTES ON TABLE 38: 2022 COLLISIONS – TOP INTERSECTIONS

Table 38 shows that the top intersections for collisions for 2022 was Allandale Road at Prince Philip Drive with 20 collisions. All of the top intersections are located in the Northeast Avalon District.